The United States and Canada

An Overview of the Region

The Land


- The United States and Canada are the two largest countries in North America.
 - -The Rio Grande is part of the southwest border of the United States and Mexico.
 - -The St. Lawrence River (or Seaway) is part of the border between the United States and Canada.

The Land

- The United States and Canada are divided into several types of landforms.
- ◆ Coastal Plain
 - Flat, rolling landscape in the east.
 - Along the Atlantic Ocean and Gulf of Mexico.
- Appalachian Mountains
 - A strip of hills just to the west of the Coastal Plain.
 - Highest Point: Mount Mitchell, North Carolina,



Mt. Mitchell, North Carolina



The Land

- Canadian Shield
 - -Flat, high, rocky plateau.
- Great Plains/Interior Plains/Central Plains
 - -Large, flat, generally fertile area in the central United States and Canada.








The Land ◆ Rocky Mountains - Starts in Alaska and runs almost to Mexico. - There are many peaks over 10,000 feet tall. • Denali (Alaska), 20,310 feet – the highest point in North America (previous name, Mt. McKinley) • Mt. Logan (British Columbia), 19,550 feet – the highest point in Canada • Mt. Whitney, 14,494 feet – the highest point in California





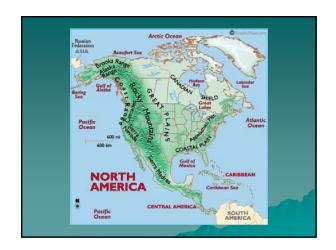
Mt. Logan






The Land

- ◆ Pacific Coast Mountain Range
 - Stretches from Alaska to California and includes:
 - ◆Alaska Range
 - ◆Coastal Range (Coast Mountains)
 - ◆Cascade Range
 - ◆Sierra Nevada (Includes Mt. Whitney)
 - More than 2,500 miles long, most of this strip of hills and valleys are no more than 100 miles wide.



The Land

- ◆ The Great Basin
 - Where the Rocky Mountains and the Pacific Coast Mountain Ranges "split" into a "bowl-shaped" region.
 - Most of the water in the Great Basin does not flow into an ocean.



Climate

- There are many kinds of climates in the United States and Canada.
- Temperatures vary.
 - -Hot in the south.
 - -Cold in the north
 - -Mild along most of the west coast.
 - -Rocky Mountains are very cold in the
 - In the Central Plains, temperatures can vary as much as 150 degrees in a year.

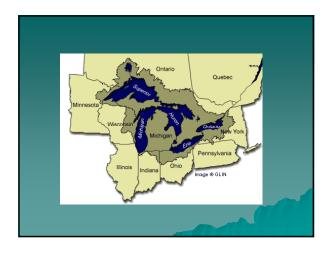
Climate

- Most of the United States and Canada are moist.
 - The Pacific Northwest gets fog and drizzle more than half of the year.
 - The Atlantic and Gulf Coasts receive violent tropical storms called hurricanes.



Climate

- ◆ Five of the worlds largest lakes, the Great Lakes, are on the border of the United States and Canada.
 - -Lake Superior
 - -Lake Michigan
 - -Lake Huron
 - -Lake Erie
 - -Lake Ontario



Climate

- One of the longest rivers in the world, the Mississippi River, flows through the Great Plains.
 - It is about 2,350 miles in length.
 - ♦If you include the Missouri River, which flows into the Mississippi River, the total length can be as long as 3,902 miles in length.



Climate

The southwestern United States is the driest region.

◆ Saguaro Cactus with Red Mountain in the Sonora Desert, Arizona.



The People

- Almost everyone in the United States and Canada speak English.
 - There are exceptions.

 - ◆Quebec French is the primary language.
 ◆California Numerous languages, with Spanish being the largest non-English
- Most children go to a public school.

The People

- Private citizens or companies run most businesses.
- People are free to practice many faiths **OR** choose not to practice any faith.

The People

- The cultural variety is because almost everyone in the United States and Canada are immigrants.
 - Immigrant a person who moves from another country to settle.
 - About 80% have roots in Europe, about 20% have roots in other parts of the world.
 - -Native Americans migrated from Asia

The People

- Canada and the United States have democracy as their form of government.
 - democracy a form of government where the people choose their own leader.

The People

- The United States consists of 50 states, with Alaska and Hawaii being "disconnected" from the other 48 states.
 - The United States also has several territories such as Puerto Rico.
- Canada has 10 provinces and 3 territories.

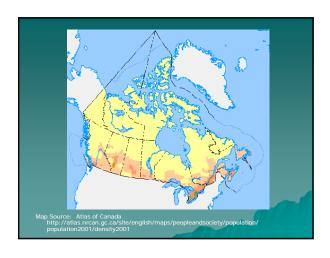


The People

- ◆ The population of the United States is about 329 million people (Source: US Census Bureau, September 18, 2018 estimate).
- The population of Canada is about 37 million (source: Statistics Canada, September 2018 estimate).

The People

- 75% of the population lives in or near cities.
- Most Canadians live within 120 miles of the United States border.



The People

- The United States has the world's most powerful economy, but Canada has a similar economy.
 - People in both countries work in many kinds of jobs and lifestyles.
 - ◆Electric lights, computers, more than one television, telephones, etc.

Farming, Ranching, and Fishing

- Most of the farm land in the United States and Canada is owned by companies.
 - Almost all farmers use machines to work their land.
 - Canada and the United States grow more food than their citizens eat.

Farming, Ranching, and Fishing

- Both countries export wheat, which is grown in the Central Plains.
 - export to sell goods or resources to other countries
- Corn and other grains are also grown on the Central Plains.



Farming, Ranching, and Fishing

- Farmers in the southern and southeastern United States earn billions of dollars growing cotton, rice, and tobacco.
- California alone grows enough vegetables to feed all of North America.
- The Pacific Northwest produces fruits and potatoes.



Farming, Ranching, and Fishing

- Both Canada and the United States have dairy farms.
 - They raise hogs, chickens, and cattle.
- Fishing is big business along the long coastlines of each country.